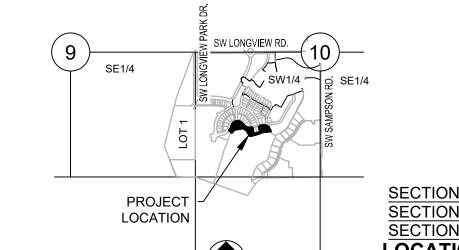
OF 1983 MISSOURI WEST ZONE, 2003 ADJUSTMENT **REFERENCE MONUMENT: JA-148** GRID FACTOR 0.9999020 COORDINATES LISTED IN U.S. FEET NORTH EAST JA-148 999842.81 20807772.26

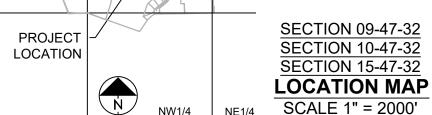
MISSOURI STATE PLANE COORDINATES

MINOR PLAT OF PERGOLA PARK, LOTS 118B1, 112A1 AND 109A

A REPLAT OF LOT 118B, "MINOR PLAT OF PERGOLA PARK LOT 118A, 118B & LOT 118C", LOT 112A, "MINOR PLAT OF PERGOLA PARK LOT 112A & 118" AND LOT 109 " PERGOLA PARK -4TH PLAT" IN THE SW 1/4 OF SECTION 10-T47-R32

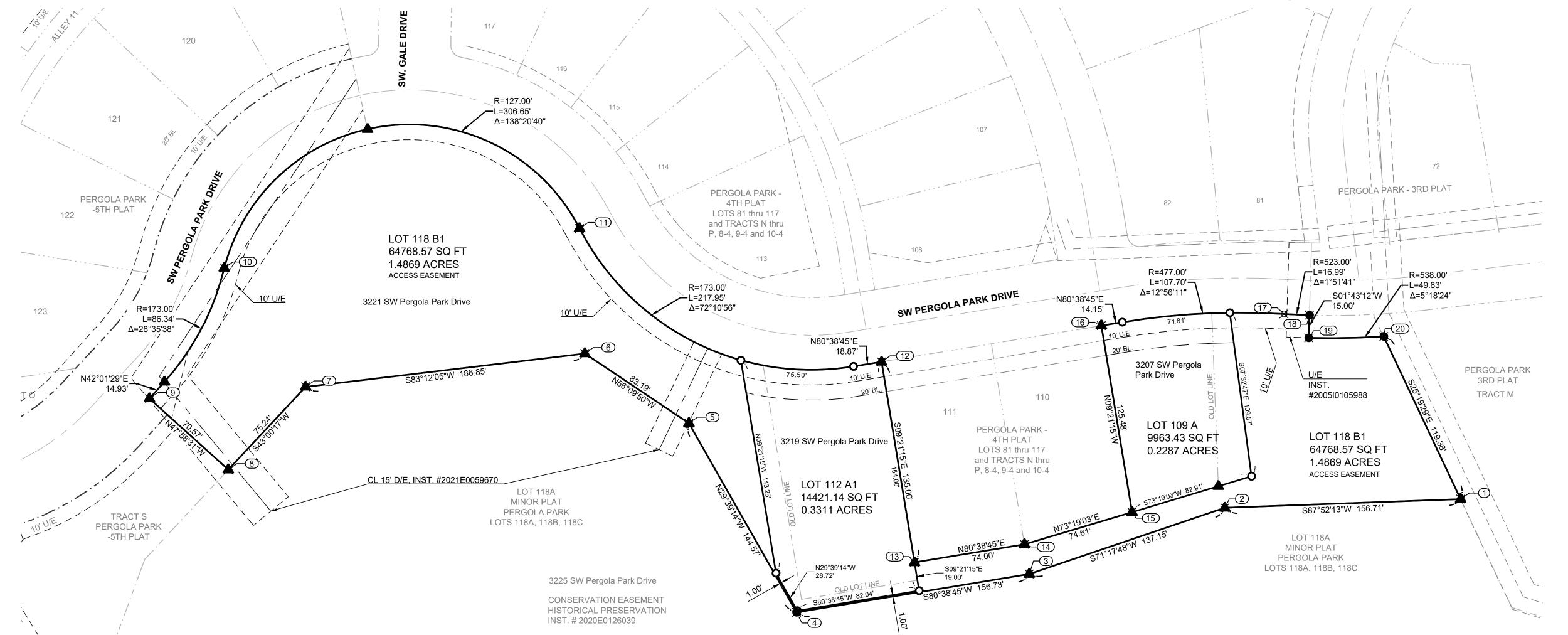
IN THE CITY OF LEE'S SUMMIT, JACKSON COUNTY, MISSOURI





This is to certify that the minor plat of "PERGOLA PARK, LOTS 118B1, 112A1 AND 109A" was submitted to and duly approved by the City of Lee's Summit, Missouri pursuant to Chapter 33 of the City of Lee's Summit Code of Ordinances, of the Unified

Jackson County Assessor Office



	Point Table			
Point #	Northing	Easting		
1	995640.61	2804071.12		
2	995634.79	2803914.52		
3	995590.80	2803784.61		
4	995565.33	2803629.96		
5	995690.97	2803558.43		
6	995737.29	2803489.33		
7	995715.17	2803303.80		
8	995660.14	2803252.48		
9	995707.39	2803200.06		
10	995794.11	2803249.80		
11	995820.34	2803485.75		
12	995731.71	2803686.40		
13	995598.51	2803708.34		
14	995610.54	2803781.36		
15	995631.96	2803852.83		
16	995755.77	2803832.43		
17	995763.48	2803953.72		

995762.70 2803970.70

995748.51 2804020.05

19 | 995747.70 | 2803970.25

LEGEND: FOUND MONUMENT AS NOTED FOUND 1/2" REBAR WITH 2007022754 CAP UNLESS OTHERWISE NOTED FOUND 1/2" REBAR WITH LS8859-F CAP

FOUND 1/2" REBAR W/ LS8859-F CAP

EXISTING LOT AND PROPERTY LINES EXISTING PLAT AND R/W LINES

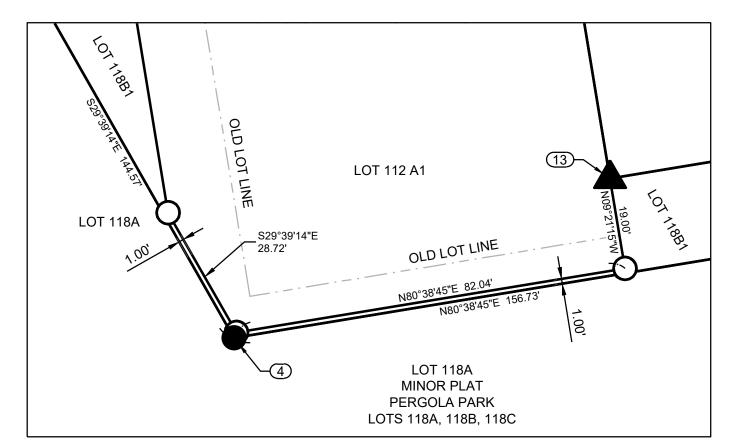
 RIGHT-OF-WAY UTILITY EASEMENT - DRAINAGE EASEMENT - BUILDING LINE

SURVEYORS NOTES:

1. This survey is based on the following recorded subdivisions. MINOR PLAT OF PERGOLA PARK LOT 118A, 118B & LOT 118C, recorded as Instrument Number 2021E0128206. MINOR PLAT OF PERGOLA PARK LOT 112A & 118, recorded as Instrument

Number 2021E0033209. PERGOLA PARK - 4TH PLAT recorded as Instrument Number 2020E0019489

- A Title report has not been furnished for this Survey.
- Basis of bearings is the MINOR PLAT OF PERGOLA PARK LOT 118A, 118B & LOT 118C", recorded as Instrument Number 2021E0128206.
- Monumentation will be set upon completion of the construction activities within this plat or within 12 months following the recording of this plat, whichever is earlier. 1/2" rebar with caps will be set at all Lot corners.
- FLOOD NOTE: Subject Property lies within Flood Zone X, defined as areas determined to be outside the 0.2% annual chance floodplain per FIRM map no. 29095C0414G, revised January 20, 2017.
- GAS AND OIL WELL NOTE: Based on the geologic data on Missouri Department of Natural Resources web site there are no known wells on the site.



DETAIL LOT 112A1 1"=20'

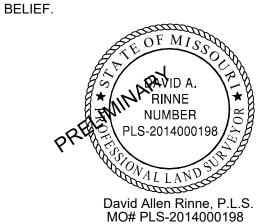
I HEREBY CERTIFY THIS PLAT WAS PREPARED UNDER MY DIRECT SUPERVISION BASED ON A FIELD SURVEY PERFORMED ON 05-08-2023 AND THAT SURVEY MEETS OR EXCEEDS THE CURRENT MISSOURI MINIMUM STANDARDS FOR PROPERTY BOUNDARY SURVEYS. THE DETAILS SHOWN HEREON ARE TRUE AND CORRECT TO THE BEST OF MY KNOWLEDGE AND

Development Ordinance.

Trisha Fowler Arcuri - City Clerk

George M. Binger, III, P.E. - City Engineer Date

Ryan A, Elam, P.E. - Director of Development Services



DESCRIPTION:

A replat of All of LOT 118B, "MINOR PLAT OF PERGOLA PARK LOT 118A, 118B & LOT 118C", a subdivision in the City of Lee's Summit, Jackson County, Missouri, as recorded as Instrument Number 2021E0128206, All of Lot 112A, "MINOR PLAT OF PERGOLA PARK LOT 112A & 118", a subdivision in the City of Lee's Summit, Jackson County, Missouri, as recorded as Instrument Number 2021E0033209, and All of Lot 109 " PERGOLA PARK -4TH PLAT" a subdivision in the City of Lee's Summit, Jackson County, Missouri, as recorded as Instrument Number 2020E0019489. All in the Southwest One-Quarter of Section 10 Township 47 North, Range 32 West and containing 2.0467 acres, more or less.

DEDICATIONS:

The undersigned owners of the property described herein have caused the same to be subdivided in the manner shown on this plat and the property shall hereafter be known as " PERGOLA PARK, LOTS 118B1, 112A1 AND 109A".

Easements: An easement or license is hereby granted to the City of Lee's Summit, Missouri, to locate, construct and maintain, or to authorize the location, construction and maintenance of poles, wires, anchors, conduits, and/or structures for water, gas, sanitary sewer, storm sewer, surface drainage channel, electricity, telephone, cable television, or any other necessary public utility or services, any or all of them, upon, over, or under those areas outlined or designated upon this plat as "Utility Easements" (U/E) or within any street or thoroughfare dedicated to public use on this plat. Grantor, on behalf of himself, his heirs, his assigns and successors in interest, hereby waives, to the fullest extent allowed by law, including, without limitation, Section 527.188, RSMo. (2006), any right to request restoration of rights previously transferred and vacation of the easement herein granted.

A perpetual easement of access upon, over and under Lot 118B, outlined and designated on this plat as "Access Easement" or "A/E", is hereby granted to Lot 118A.

OWNERSHIP AFFIDAVIT: Owner of Lot 118 B1

STATE OF MISSOURI COUNTY OF JACKSON

Before me personally appeared Russell G. Pearson, who being by me sworn did say that he is an authorized signatory for NLV PERGOLA PARK LLC, a Missouri limited liability company and owner of the property identified on this plat, and acknowledges the submission of the application for subdivision of said property under the City of Lee's Summit Unified Development Ordinance.

Dated this day of , 2023	By	
	Russell G. Pearson	
Subscribed and sworn to before me this this	day of , 2023	

Notary Public

My Commission Expires

Print Name

OWNERSHIP AFFIDAVIT: Owner of Lot 109 A

STATE OF MISSOURI COUNTY OF JACKSON

Before me personally appeared Kevin W. Dunn and Erin E. Dunn, who being by me sworn did say that they are the owner of the property identified on this plat, and acknowledges the submission of the application for subdivision of said property under the City of Lee's Summit Unified Development Ordinance.

Subscribed and sworn to before me this this ____ day of _

Print Name My Commission Expires:_

OWNERSHIP AFFIDAVIT: Owner of Lot 112 A1

STATE OF MISSOURI

COUNTY OF JACKSON

Before me personally appeared Corey Michael Casey and Kelly Leigh Casey, who being by me sworn did say that they are the owner of the property identified on this plat, and acknowledges the submission of the application for subdivision of said property under the City of Lee's Summit Unified Development Ordinance.

Corey Michael Casey

Subscribed and sworn to before me this this ____ day of _ Notary Public

Print Name My Commission Expires:

OWNER/DEVELOPER: NLV PERGOLA PARK LLC C/O BOX REAL ESTATE DEVELOPMENT LLC 3152 SW GRANDSTAND CIRCLE LEE'S SUMMIT, MO 64081



14920 West 107th Street • Lenexa, Kansas 66215 Ph: (913) 492-5158 • Fax: (913) 492-8400 • WWW.SCHLAGELASSOCIATES.COM Missouri State Certificates of Authority #E2002003800-F #LAC2001005237 #LS2002008859-F

MINOR PLAT OF DATE 6-20-2023 PERGOLA PARK LOTS DRAWN BY 118B1, 112A1 AND 109A CHECKED BY

REV1: 2023.06.22

SHEET NO. 1 PROJ. NO. 23-136