Missouri State Plane Coordinate System 1983, Missouri West Zone (2003 Adjustment)

Reference Monument: JA-134 Combined Scale Factor: 0.999903519 308596.423 308585.194 862349.445 308493.385 862347.226 308495.842 862243.438 308580 037 862245.474

862196.599

N88°38'51"W 160.39'

Unplatted

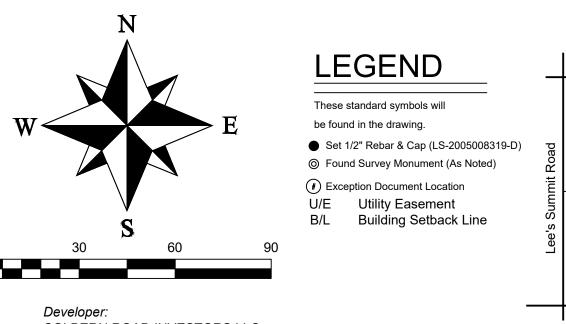
Future Lot

312470.096 862368.274 Coordinates Shown in Meters

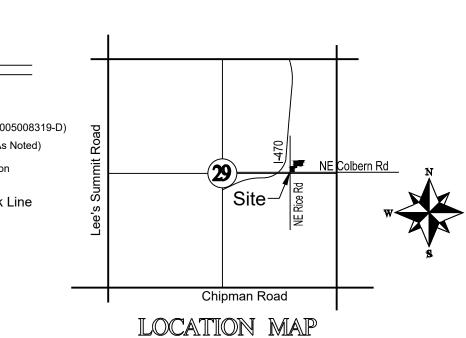
308581.189

Minor Plat Colbern Road Investments, Lots 1 & 2

Section 29, Township 48, Range 31 Lee's Summit, Jackson County, Missouri



COLBERN ROAD INVESTORS LLC 1325 FAIR MARKET DR WENTZVILLE, MO 63385



SECTION 29-T48N-R31W

PLAT DESCRIPTION:

A TRACT OF LAND BEING LOCATED IN SECTION 29, TOWNSHIP 48, RANGE 31, LEE'S SUMMIT, JACKSON COUNTY MISSOURI, BEING MORE PARTICULARLY DESCRIBED AS

BEGINNING AT THE SOUTHWEST CORNER OF LOT 4 OF RICE ACRES, LOTS 4 & 5, A SUBDIVISION IN SAID LEE'S SUMMIT, MISSOURI; THENCE NORTH 88° 38' 41" WEST, A DISTANCE OF 340.60 FEET: THENCE NORTH 1° 23' 04" EAST, A DISTANCE OF 276.31 FEET: THENCE NORTH 88° 38' 51" WEST, A DISTANCE OF 160.39 FEET: THENCE NORTH 01° 40' 14" EAST, A DISTANCE OF 50.00 FEET; THENCE SOUTH 88° 38' 51" EAST, A DISTANCE OF 386.10 FEET; THENCE ALONG A CURVE TO THE LEFT TANGENT TO THE PRECEDING COURSE AND HAVING A RADIUS OF 15.00 FEET, AN ARC DISTANCE OF 14.57 FEET; THENCE ALONG A REVERSE CURVE TO THE RIGHT, HAVING A RADIUS OF 56.00 FEET, AN ARC DISTANCE OF 142.37 FEET, TO A POINT ON THE WEST LINE OF SAID LOT 4, RICE ACRES; THENCE SOUTH 1° 23' 04" WEST, A DISTANCE OF 301.30 FEET

TRACT CONTAINS 120,403.55 SF (2.76 ACRES) MORE OR LESS.

THE UNDERSIGNED PROPRIETOR OF THE ABOVE DESCRIBED TRACT OF LAND HAS CAUSED THE SAME TO BE SUBDIVIDED IN THE MANNER SHOWN ON THE ACCOMPANYING MINOR PLAT, WHICH PLAT AND SUBDIVISION SHALL HEREAFTER BE KNOWN AS:

"COLBERN ROAD INVESTMENTS, LOTS 1 & 2"

EASEMENTS:

Rice Acres, Lots 4 & 5

Doc. No. 2021E0043061

CONSTRUCTION AND MAINTENANCE OF POLES, WIRES, ANCHORS, CONDUITS, AND/OR STRUCTURES FOR WATER, GAS, SANITARY SEWER, STORM SEWER, SURFACE DRAINAGE CHANNEL ELECTRICITY TELEPHONE CABLETELEVISION OR ANY OTHER NECESSARY PUBLIC UTILITY OR SERVICES ANY OR ALL OF THEM UPON OVER OF USE ON THIS PLAT. GRANTOR, ON BEHALF OF HIMSELF, HIS HEIRS, HIS ASSIGNS AND SUCCESSORS IN INTEREST, HEREBY WAIVES, TO THE FULLEST EXTENT ALLOWED BY LAW, INCLUDING, WITHOUT LIMITATION, SECTION 527.1888 RSMo. (2006), ANY RIGHT TO REQUEST RESTORATION OF RIGHTS PREVIOUSLY TRANSFERRED AND VACATION OF THE EASEMENT HEREIN GRANTED.

BUILDING LINES:

BUILDING LINES OR SETBACK LINES ARE HEREBY ESTABLISHED AS SHOWN ON THE ACCOMPANYING PLAT AND NO BUILDING OR PORTION THEREOF SHALL BE

SIDEWALKS

SIDEWALKS SHALL BE INSTALLED AT THE TIME THE PUBLIC INFRASTRUCTURE IS INSTALLED WITHIN LOT 1

OIL - GAS WELLS:

THERE IS NO VISIBLE EVIDENCE OF ABANDONED OIL OR GAS WELLS LOCATED WITHIN THE PLAT BOUNDARIES, AS IDENTIFIED IN "ENVIRONMENTAL IMPACT STUDY OF ABANDONED OIL AND GAS WELLS IN LEE'S SUMMIT, MISSOURI," EDWARD ALTON MAY JR., P.E., 1995.

ACESS EASEMENT:

AN EASEMENT IS HEREBY ESTABLISHED FOR THE MUTUAL BENIFIT OF THE PRESENT AND FUTURE OWNERS OF THE LOTS SHOWN ON THIS PLAT, THEIR MORTGAGEE, TENANTS, AND BUSINESS INVITEES FOR THE PURPOSE OF PROVIDING VEHICULAR ACCESS TO AND FROM THE LOTS SHOWN ON THIS PLAT, FOR MAIL AND PARCEL DELIVERIES, TRASH PICKUP, UTILITY MAINTENANCE, AND FIRE, POLICE, AND MEDICAL SERVICES UPON, OVER, AND ACROSS THOSE AREAS DESIGNATED ON THIS PLAT AS "ACCESS EASEMENT" (A/E). THE ACCESS EASEMENT SHALL BE MAINTAINED TO THE LIMITS OF EACH LOT LINE BY THE RESPECTIVE LOT OWNER.

OWNER

IN TESTIMONY THEREOF: COLBERN ROAD INVESTORS LLC, HAS CAUSED THESE PRESENT TO BE SIGNED THIS ______ DAY OF _____

MY COMMISSION EXPIRES

NOTARY CERTIFICATION

 $_{ extsf{.}}$, 20 $_{ extsf{.}}$, BEFORE ME, THE UNDERSIGNED NOTARY PUBLIC, PERSONALLY APPEARED $_{ extsf{.}}$ COLBERN ROAD INVESTORS LLC, TO ME KNOWN TO BE THE PERSON DESCRIBED HEREIN AND WHO EXECUTED THE FOREGOING INSTRUMENT ON BEHALF OF SAID COMPANY AND BEING DULY SWORN BY ME DID ACKNOWLEDGE THAT HE/SHE EXECUTED THE FOREGOING INSTRUMENT AS THEIR FREE ACT AND DEED.

I HAVE SET MY HAND AND AFFIXED MY SEAL THE DAY AND YEAR LAST WRITTEN ABOVE.

Southeast Corner, Section 29, Township 48N, Range 31W Found Aluminum Monument Stamped "MO 2000151303"

SURVEYOR'S GENERAL NOTES:

1). This survey is based upon the following information provided by the client or researched by this surveyor.

- Southwest Corner, Section 29, Township 48N, Range 31W

(A). Rice Acres - Lot 2, recorded in Book 61 at Page 11. (B). Lot 1 Rice Acres, Recorded as Document Number 1905842. (C). Minor Plat Rice Acres, Lots 4 & 5, Recorded as Document Number 2021E0043061.

Found "+" on Concrete Bridge

- 2). This survey meets or exceeds the accuracy standards of a (SUBURBAN) Property Boundary Survey as defined by the Missouri Standards for Property Boundary Surveys.
- 3). The Title report was furnished by Coffelt Land Title Inc, Policy No. 21050206, dated July 27, 2021.
- 4). Bearings shown hereon are based upon bearings described in the Minor Plat Rice Acres, Lots 4 & 5, Recorded as Document Number 2021E0043061.
- 5). This company assumes no responsibility in the location of existing utilities within the subject premises. This is an above-ground survey. The underground utilities, if shown, are based on information provided by the various utility companies and these locations should be considered approximate. There may be additional underground utilities not shown on this drawing. - Dig Rite Ticket #150071203, 150071179, 150071171
- 6). Subsurface and environmental conditions were not surveyed or examined or considered as a part of this survey. No evidence or statement is made concerning the existence or underground or overhead conditions, containers or facilities that may affect the use or development of this property. No attempt has been made to obtain or show data concerning existence, size, depth, conditions, capacity or location of any utility existing on the site, whether private, municipal or public owned.
- 7) This property is located outside the 100 year flood plain, zone "x" as shown on the Firm panel No. 29095C0430G effective date: January 20, 2017.

APPROVED BY JACKSON COUNTY ASSESSORS OFFICE:

N88°38'41"W 340.60'

N88°28'52"W 1881.97'

Future Lot

S88°38'51"E 255.59'

Lot 2

73,021.12 sq. ft (1.68 Ac.)

256.00'

c/l Bearing N88°38'41"W

c/l NE Colbern Rd (100' Public ROW)

South Line NE ¹/₄ Section 29, Township 48 N, Range 31 W

No Direct Access to Colbern Road

Existing 4' Sidewalk

S88°38'51"E 386.10'

Access Easement Future NE Ikerd Rd

(Future 50' Public ROW)

FUTURE 5' SIDEWALK

R=15.00' L=14.57'

47,382.43 sq. ft (1.09 Ac.)

(Future Public Right

of Way)

L=23.57'

976.91

FUTURE 5' SIDEWALK

THIS IS TO CERTIFY THAT THE MINOR PLAT OF COLBERN ROAD INVESTMENTS, LOTS 1 & 2, WAS SUBMITTED TO AND DULY APPROVED BY THE CITY OF LEE'S SUMMIT, MISSOURI, PURSUANT TO CHAPTER 33 OF THE CITY OF LEE'S SUMMIT CODE OF ORDINANCES, THE UNIFIED DEVELOPMENT ORDINANCE.

Point of Beginning

SW Corner of Lot 4 Rice Acres, Lots 4 & 5

Fnd ½" Bar W/Cap MOLC366

Ryan A. Elam, P.E., Director of Development Services

84.60'

CITY OF LEE'S SUMMIT:


Trisha Fowler Arcuri.

George M Binger, III P.E., City Engineer

SURVEYOR'S CERTIFICATION:

I HEREBY CERTIFY THAT I HAVE MADE A SURVEY OF THE PREMISES DESCRIBED HEREIN WHICH MEETS OR EXCEEDS THE CURRENT "MISSOURI MINIMUM STANDARDS FOR PROPERTY BOUNDARY SURVEYS" AS JOINTLY ESTABLISHED BY THE MISSOURI BOARD FOR ARCHITECTS, PROFESSIONAL ENGINEERS. PROFESSIONAL LAND SURVEYORS, AND LANDSCAPE ARCHITECTS AND THE MISSOURI DEPARTMENT OF AGRICULTURE AND RESOURCE ASSESSMENT AND THAT THE RESULTS OF SAID SURVEY ARE REPRESENTED ON THIS PLAT TO THE BEST OF MY PROFESSIONAL KNOWLEDGE AND BELIEF.

MATTHEW J. SCHLICHT, MOPLS 2012000102 ENGINEERING SOLUTIONS, LLC., MO CORP LS 2005008319-D



PROFESSIONAL SEAL

