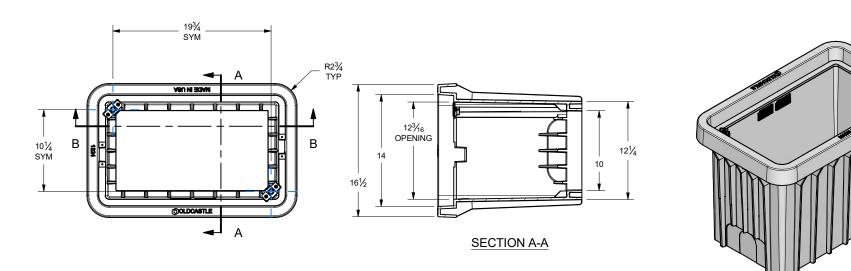
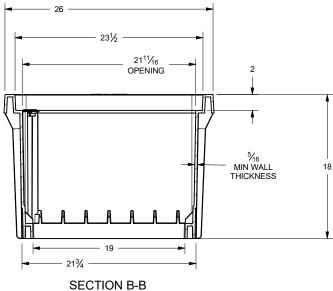
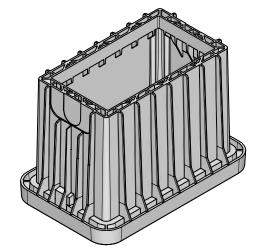


15 of 15



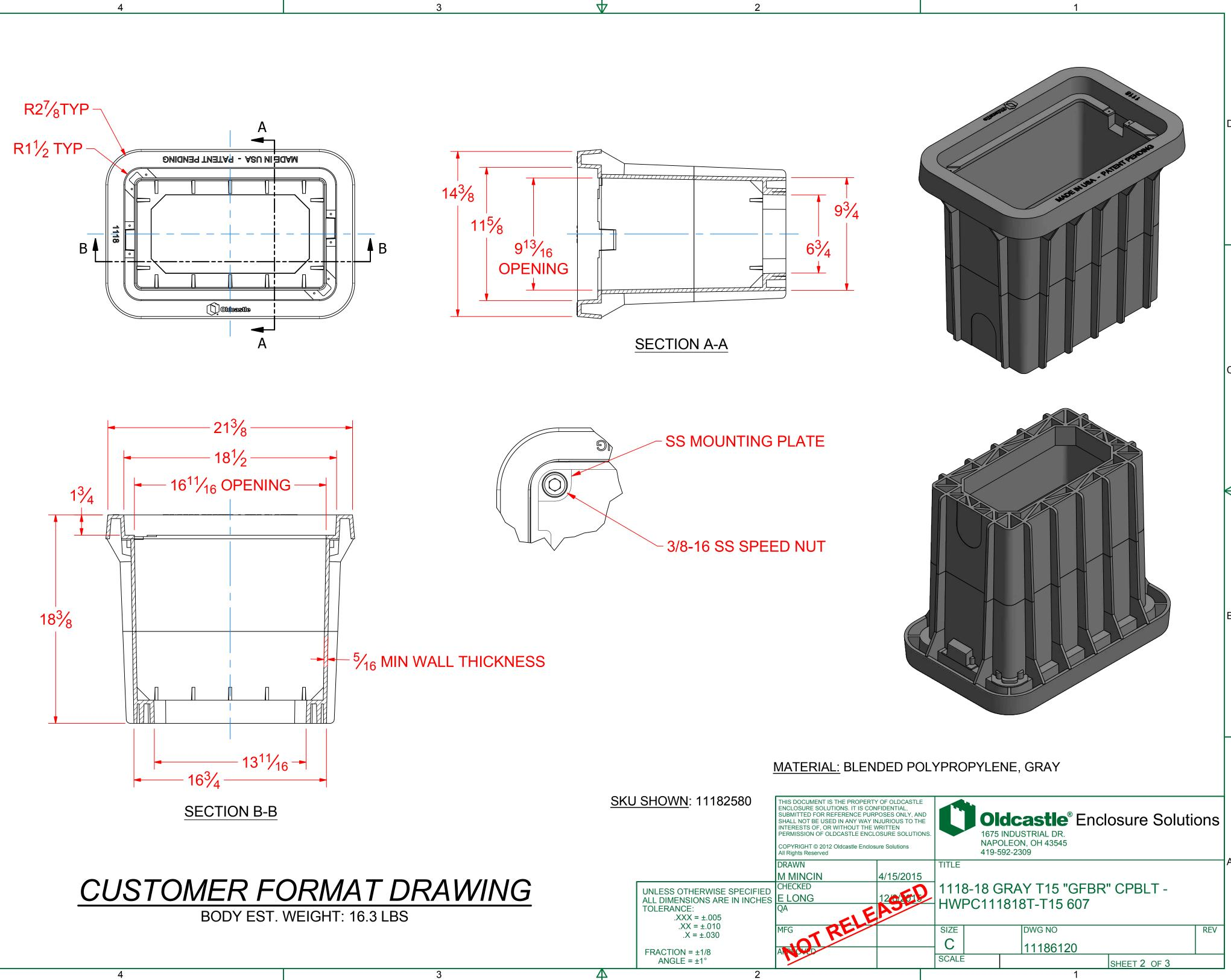






TOTAL EST. UNIT WEIGHT: 41.69 LBS EST. LID WEIGHT: 15.79 LBS | EST. BODY WEIGHT: 25.9 LBS



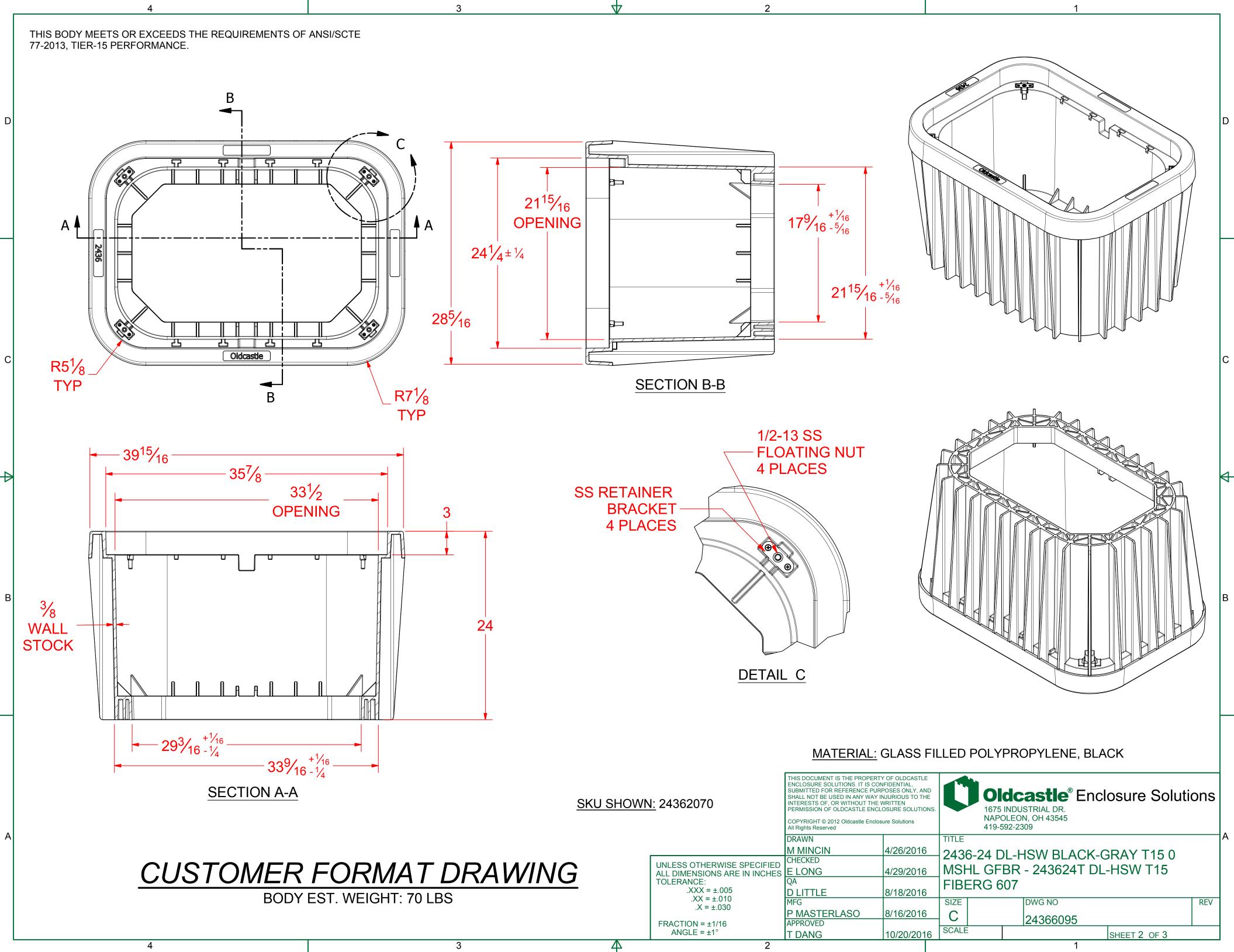


D

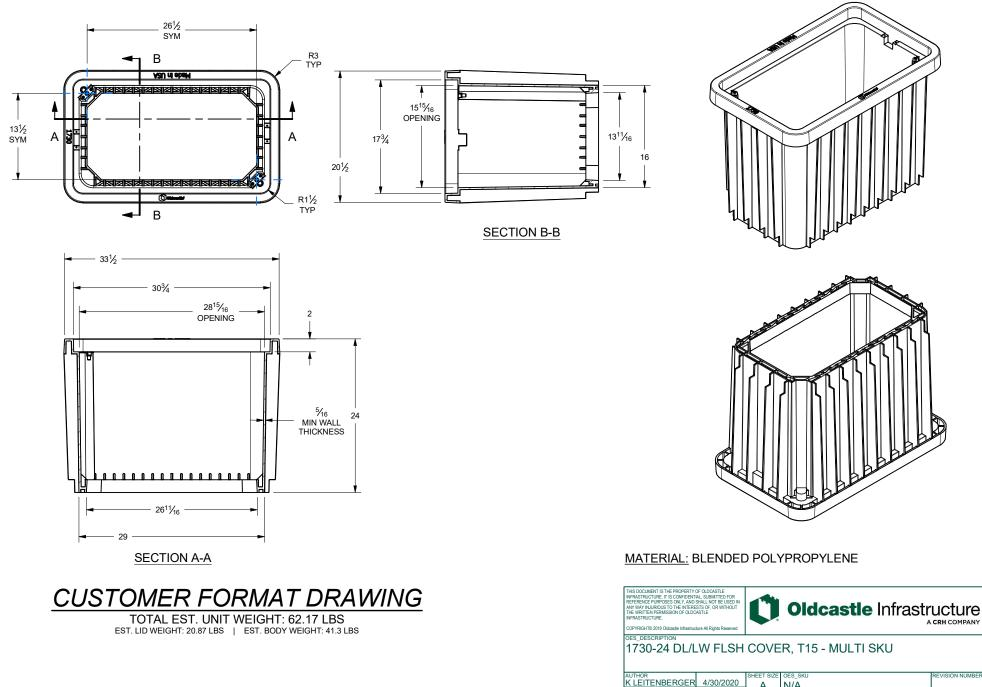
С

В

А




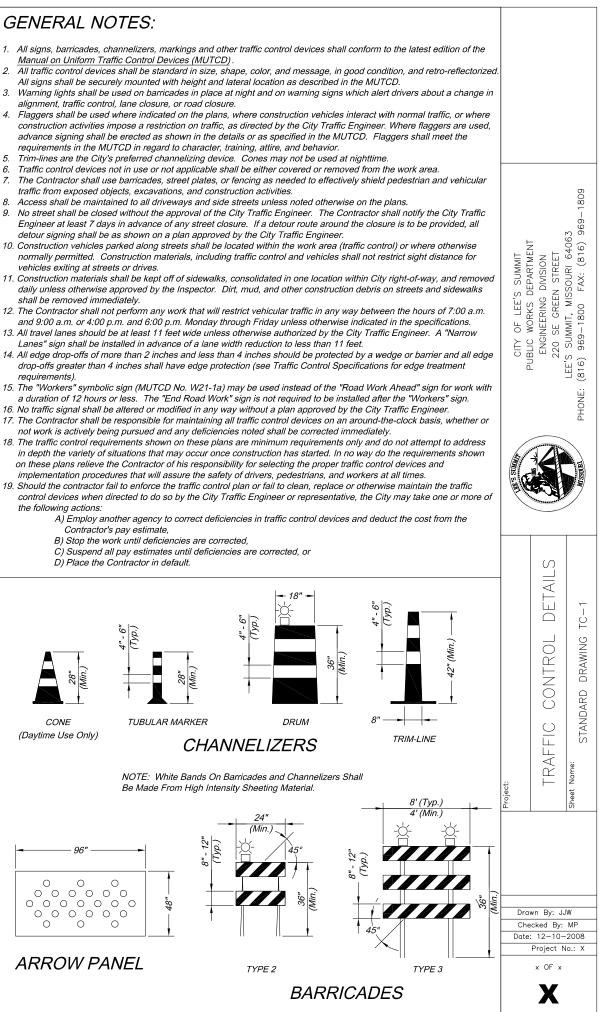
2070	SUBMITTED FOR REFERENCE PURPOSES ONLY, AND SHALL NOT BE USED IN ANY WAY INJURIOUS TO THE INTERESTS OF, OR WITHOUT THE WRITTEN PERMISSION OF OLDCASTLE ENCLOSURE SOLUTIONS. COPYRIGHT © 2012 Oldcastle Enclosure Solutions All Rights Reserved		ie	Oldcastle [®] Enclosure Solutions 1675 INDUSTRIAL DR. NAPOLEON, OH 43545 419-592-2309				
	DRAWN		TI	TLE				А
	M MINCIN	4/26/2016	$\mathbf{b} 2$	A36_24 D	I-HSW/BLACK-C			
OTHERWISE SPECIFIED	CHECKED			2436-24 DL-HSW BLACK-GRAY T15 0				
NSIONS ARE IN INCHES	E LONG	4/29/2016	<u>5</u> IV	MSHL GFBR - 243624T DL-HSW T15 FIBERG 607				
ICE:	QA		F					
<xx =="" ±.005<br="">.XX = ±.010</xx>	D LITTLE	8/18/2016	5					
$X = \pm .030$	MFG			IZE	DWG NO		REV	
	P MASTERLASO	8/16/2016	<u>)</u> (C	24366095			
$N = \pm 1/16$	APPROVED			CALE	24300093			
$E = \pm 1^{\circ}$	T DANG	10/20/201	6	JALL		SHEET 2 OF 3		
2					1			



N/Ā Α 4/30/2020 SCALE: 1/15 FILE NAME: 0030984.idw SHEET 5 OF 6

E LONG





TRAFFIC CONTROL FOR UNDERGROUND INSTALLATION ACROSS ROADS

SLSS					
SPEED LIMIT	SIGN SPACING				
60/70 MPH	1000' +/-				
50/55 MPH	500′ +/-				
40/45 MPH	350′ +/-				
0/35 MPH	200′ +/-				

This plan is to be used on all street crossings

-150'+

-50′+∕

-150'+/--

-50'+/

This plan is to be used on all street crossings in this package. NW Pryor Rd, NW Grady Ct, NW Joshua Dr, NW Shamrock Ave, NW Ambersham Dr, NW Killaney Ln, NW Obrien Rd, NW Ashurst Dr, NW Kaylea Ct. See attached maps.



BRET SIMONS EMAIL: bret.simons@aeg.cc

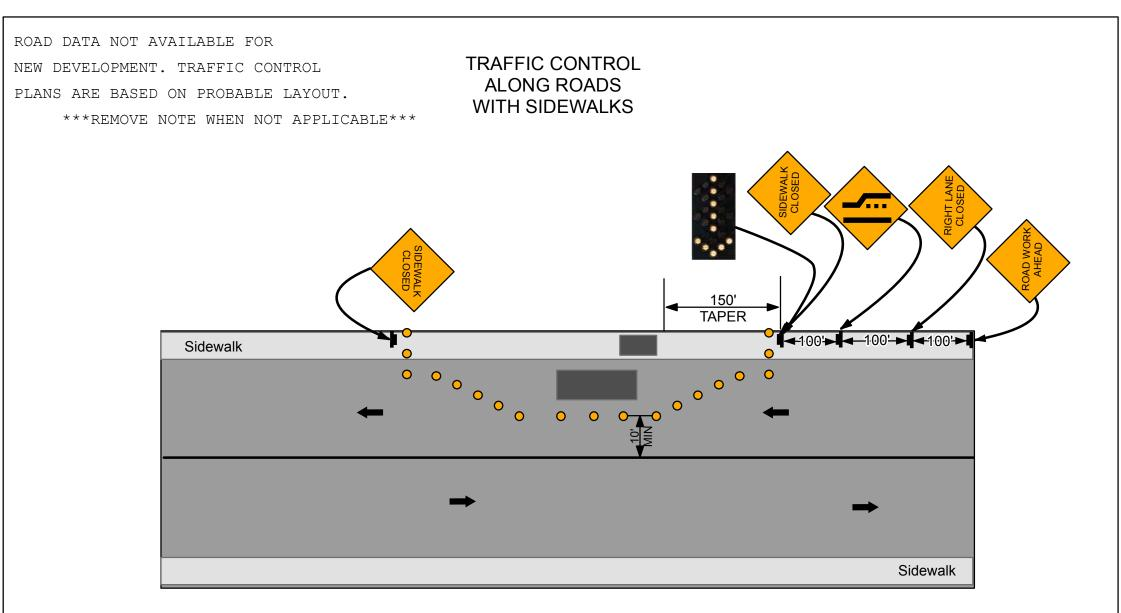
Legend

- CONE PLACEMENT
- SIGNAGE PLACEMENT

SIGNS AND CONES MOVE AS WORK PROGRESSES



-SLSS



This plan is to be used on all 2 lane roads with sidewalks in this package. NW Grady Ct, NW Joshua Dr, NW Shamrock Ave, NW Ambersham Dr, NW Killaney Ln, NW Obrien Rd, NW Ashurst Dr, NW Kaylea Ct. See attached maps.



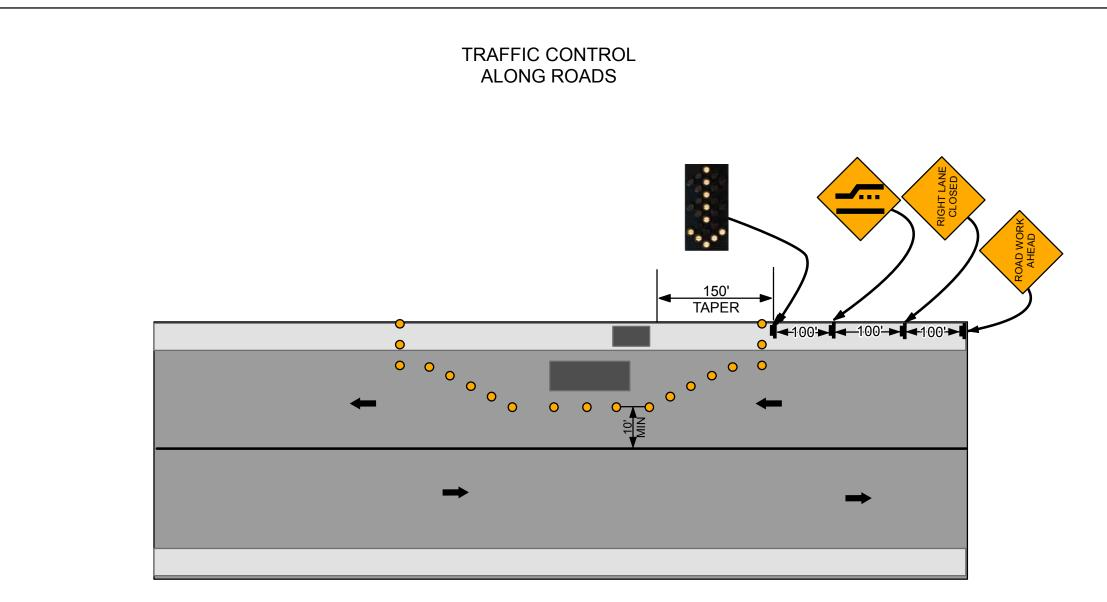
BRET SIMONS EMAIL: bret.simons@aeg.cc

Legend

- CONSTRUCTION VEHICLE
- CONE PLACEMENT
- SIGNAGE PLACEMENT

SIGNS AND CONES MOVE AS WORK PROGRESSES





This plan is to be used on all 2 lane roads in this package. INW Grady Ct, NW Joshua Dr, NW Shamrock Ave, NW Ambersham Dr, NW Killaney Ln, NW Obrien Rd, NW Ashurst Dr, NW Kaylea Ct. See attached maps.



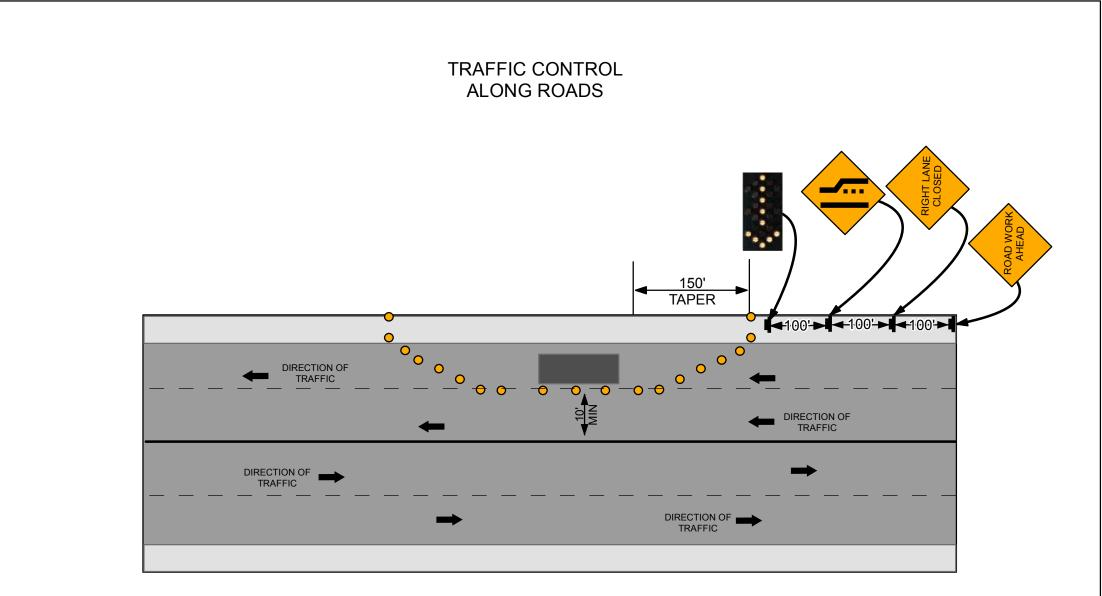
BRET SIMONS EMAIL: bret.simons@aeg.cc

Legend

- CONSTRUCTION VEHICLE
- CONE PLACEMENT
- SIGNAGE PLACEMENT

SIGNS AND CONES MOVE AS WORK PROGRESSES





This plan is to be used on all 4 lane roads in this package. NW Pryor Rd. See attached maps.



BRET SIMONS EMAIL: bret.simons@aeg.cc

Legend

- CONSTRUCTION VEHICLE
- CONE PLACEMENT
- SIGNAGE PLACEMENT

SIGNS AND CONES MOVE AS WORK PROGRESSES

